

WELCOME TO ONLINE CLASS

SESSION: 3

CLASS: III

SUBJECT- SOCIAL SCIENCE

CHAPTER NUMBER: 03

CHAPTER NAME: CONTINENTS AND OCEANS

SUBTOPIC: Oceans and Continents



CHANGING YOUR TOMORROW

Website: www.odmegroup.org

Email: info@odmps.org

Toll Free: **1800 120 2316**

Sishu Vihar, Infocity Road, Patia, Bhubaneswar-751024

LEARNING OBJECTIVE:

TO ENABLE THE CHILDREN TO UNDERSTAND CONTINENTS AND OCEANS

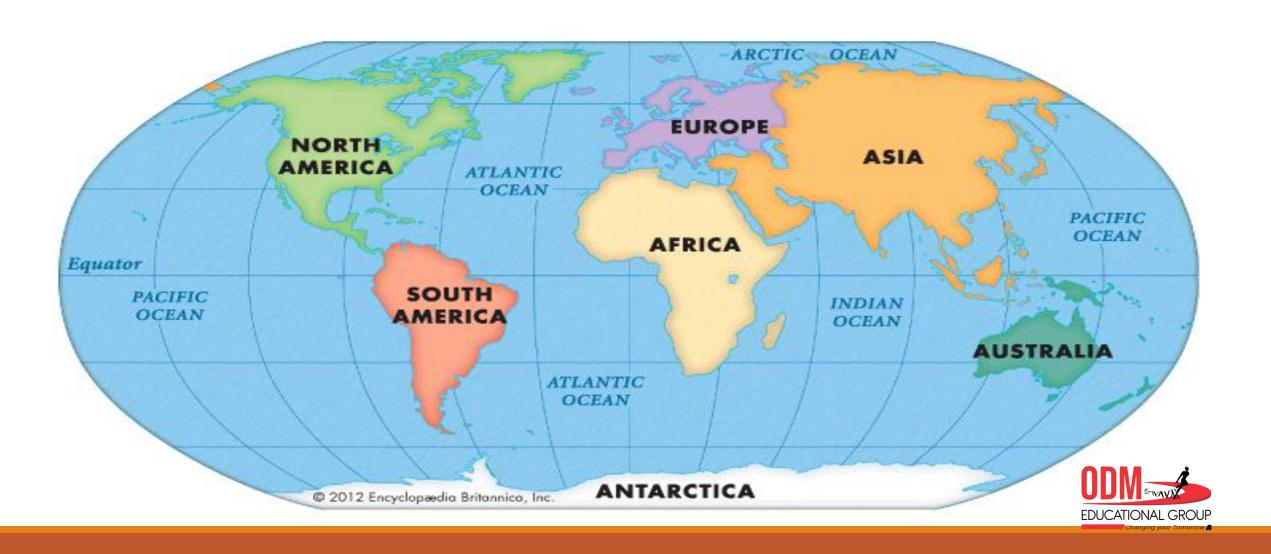


Continents and Oceans

- Continent Largest land masses on the planet.
- BIGGER than countries, states, counties, cities.
- The blue areas on map show water body and the brown areas show landmasses.
- Ocean Largest body of water on the planet
- BIGGER than seas, lakes, ponds, and mud puddles.
- Oceans are very deep.

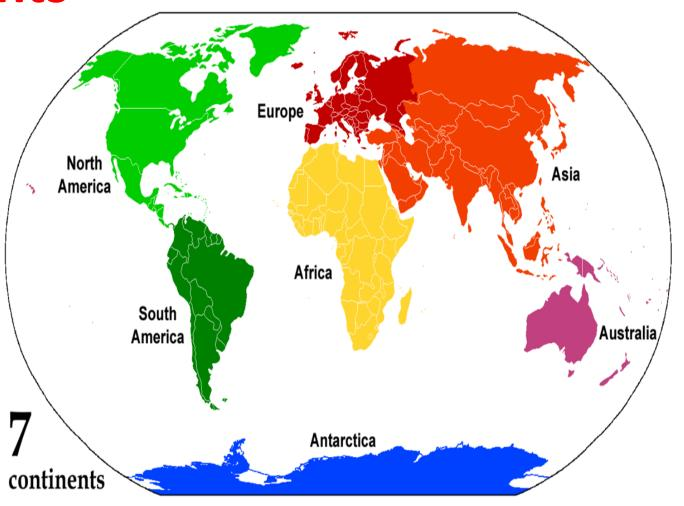


Continents and Oceans



Continents

- 1. Asia
- 2. North America
- 3. South America
- 4. Australia
- 5. Europe
- 6. Africa
- 7. Antarctica





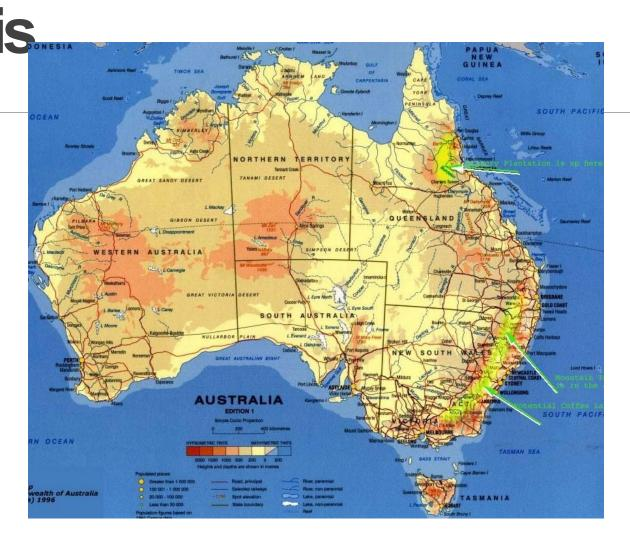
The LARGEST continent is...



Asia!!! - Home to 60% of the world's population



The smallest continent

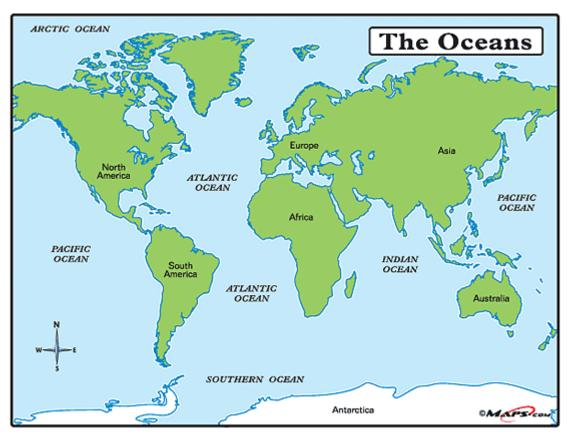


Australia



Oceans

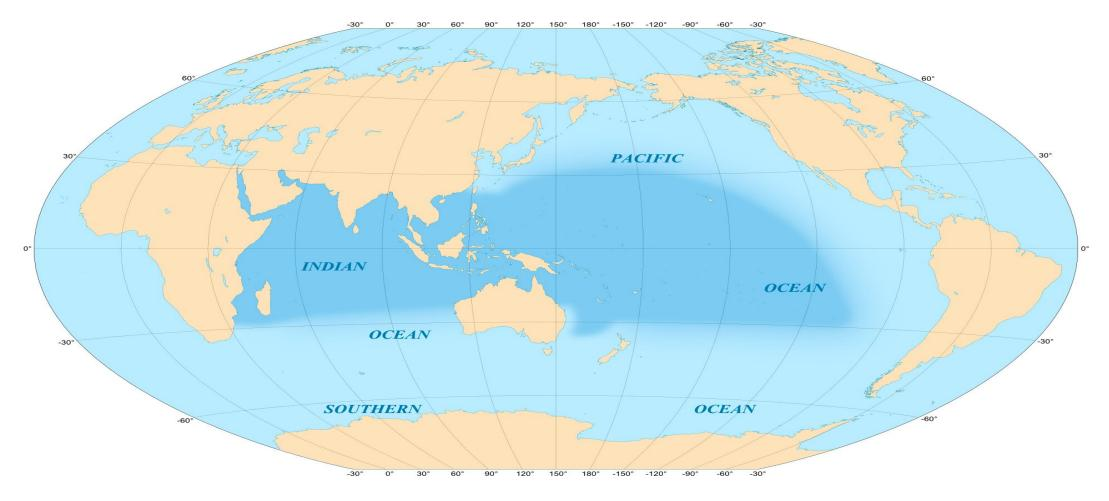
- 1. Atlantic
- 2. Pacific
- 3. Arctic
- 4. Indian
- 5. Southern



<u>This Photo</u> by Unknown Author is licensed under <u>CC BY-SA-NC</u>

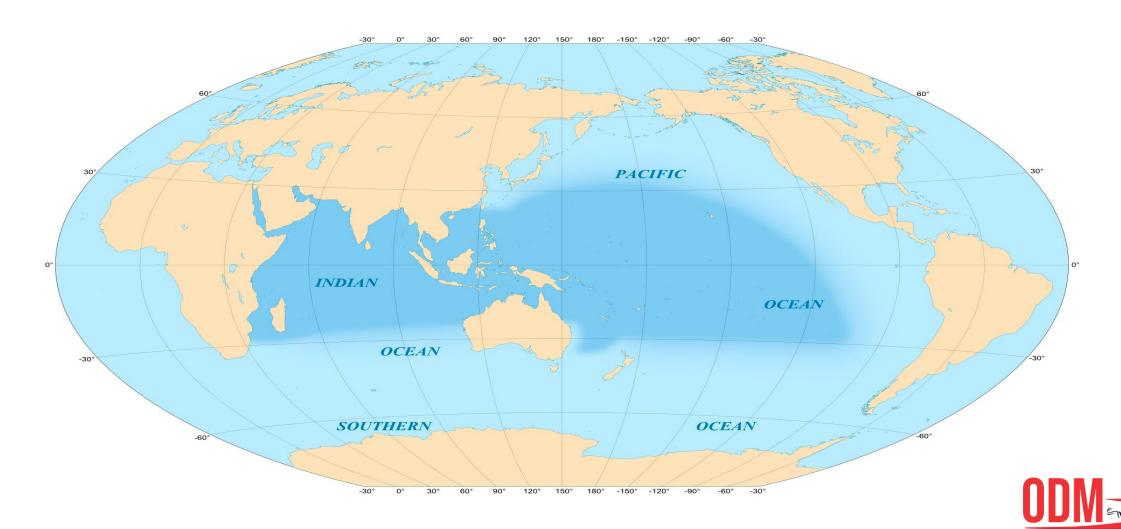


The LARGEST ocean is... Pacific OCEAN





The smallest OCEANS is... Arctic Ocean



Changing your Tomorrow

Continents

- 1. Asia
- 2. North America
- 3. South America
- 4. Australia
- 5. Europe
- 6. Africa
- 7. Antarctica

Oceans

- 1. Atlantic
- 2. Pacific
- 3. Arctic
- 4. Indian
- 5. Southern



CHILDREN GAIN BRIEF KNOWLEDGE ABOUT THE CONTINENT AND OCEANS ON THE MAP.



HOME WORK

Write List the continents and oceans in your project record



THANKING YOU ODM EDUCATIONAL GROUP

