

## WELCOME TO ONLINE CLASS

**SESSION: 1** 

**CLASS: III** 


SUBJECT- SOCIAL SCIENCE

**CHAPTER NUMBER: 04** 

**CHAPTER NAME : OUR COUNTRY INDIA** 

**SUBTOPIC: Introduction and The** 

**Himalayan Mountain Ranges** 



**CHANGING YOUR TOMORROW** 

Website: www.odmegroup.org

Email: info@odmps.org

Toll Free: **1800 120 2316** 


Sishu Vihar, Infocity Road, Patia, Bhubaneswar-751024

#### **LEARNING OBJECTIVE:**

# TO ENABLE THE CHILDREN TO KNOW ABOUT LANDFORMSOF INDIA




# Mountain





### Island




# Plain





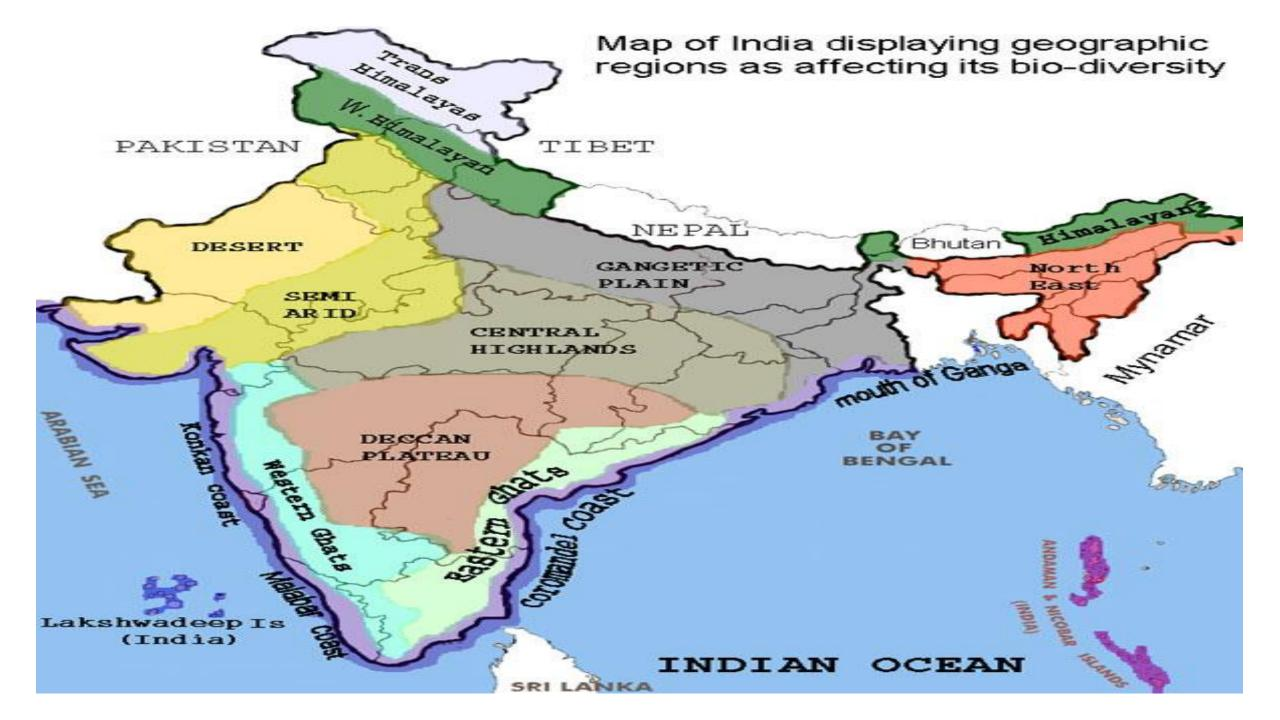
# Valley



# **DESERT**







#### **INDIA**

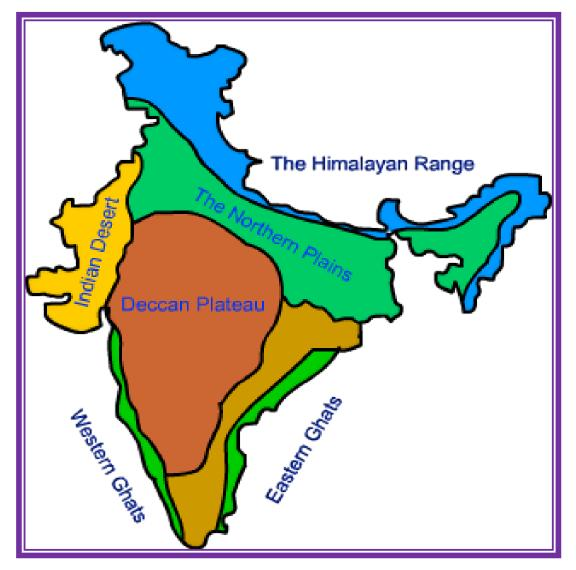
- India is a part of continent Asia.
- It is the seventh largest country in the world.
- It is the most populated country in the world after China.
- India is called a 'land of diversity'.
- It has many landforms like mountains, plains, plateaus, deserts and islands.
- Very few countries in the world can boast of so much variety.
- This is what makes India so beautiful.



# **Physical Features**

On the basis of its physical features, India can be divided into five main regions:

- The Himalayan Mountain Ranges
- The Northern Plains
- The Thar Desert
- The Deccan Plateau and the Ghats
- The Islands





# The Himalayan Mountain Ranges

- Mountains are portions of the Earth that rise steeply from the surrounding area.
- A chain of mountains forms a range.
- All along the north of our country lie the mighty Himalayan mountain ranges.
- These ranges have some of the highest peaks in the world.
- Mount Everest the highest peak in the world is a part of the Himalayan range.
- The high peaks are covered with snow throughout the year and the region is extremely cold.
- Many of our big rivers like the Ganga,
- Yamuna and Brahmaputra start from the Himalayas.
- As they flow down to plains, several smaller rivers join the main rivers.
- The melting snow from the mountains keep these rivers fed through the hot and dry summer months.
- As we move down to the lower slopes, we find thick forests.
- This is called the terai region.



#### **HOME ASSIGNMENT:**

Name the ranges of Himalaya in your S.SC notebook



#### **LEARNING OUTCOME:**

# Students will be know about the physical features of India



# THANKING YOU ODM EDUCATIONAL GROUP

