

WELCOME TO ONLINE CLASS

SESSION: 1 **CLASS : III SUBJECT- SOCIAL SCIENCE CHAPTER NUMBER: 03 CHAPTER NAME : CONTINENTS AND OCEANS**



SUBTOPIC : Introduction, Globe and Maps

CHANGING YOUR TOMORROW

Website: www.odmegroup.org Email: info@odmps.org

Toll Free: 1800 120 2316 Sishu Vihar, Infocity Road, Patia, Bhubaneswar-751024

LEARNING OBJECTIVE :

TO ENABLE THE CHILDREN TO UNDER STAND GLOBE AND MAPS



Where do we live

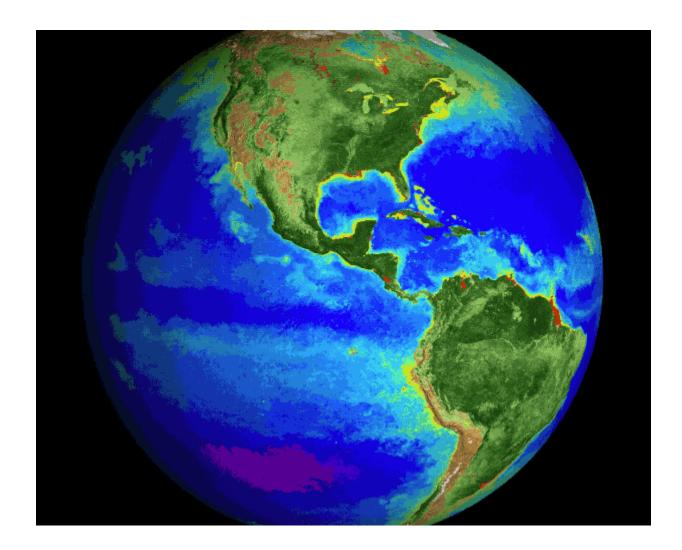


We live on the planet Earth.



How Life Began

Shape of the Earth



Earth looks like a huge ball.



GLOBE



- Globe is a man made three dimensional model of Earth.
- Globe shows the exact position of continent, country, ocean seas
- We can rotate to see the different places.
- However globe is not big enough to show all the places detail.



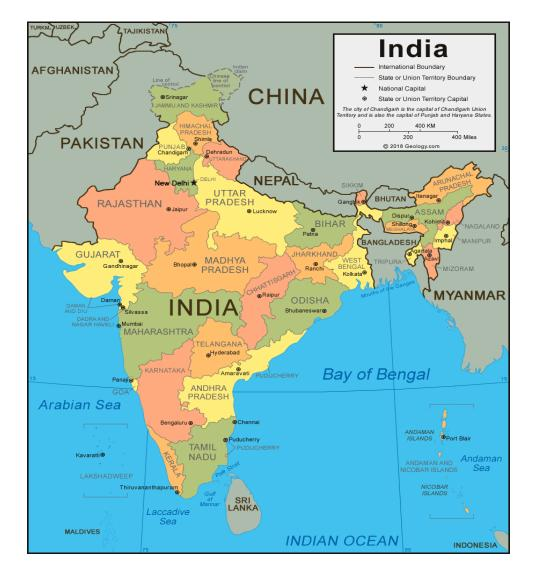
- Maps are two dimensional representation of globe.
- A map is a representation or a drawing of the earth's surface, or a part of it, on a flat surface.
- It could be hand drawn or printed.
- It helps us identify the <u>places</u> and <u>locations</u> wit hin an area helping us to navigate from one place to another.







India Map




World Map





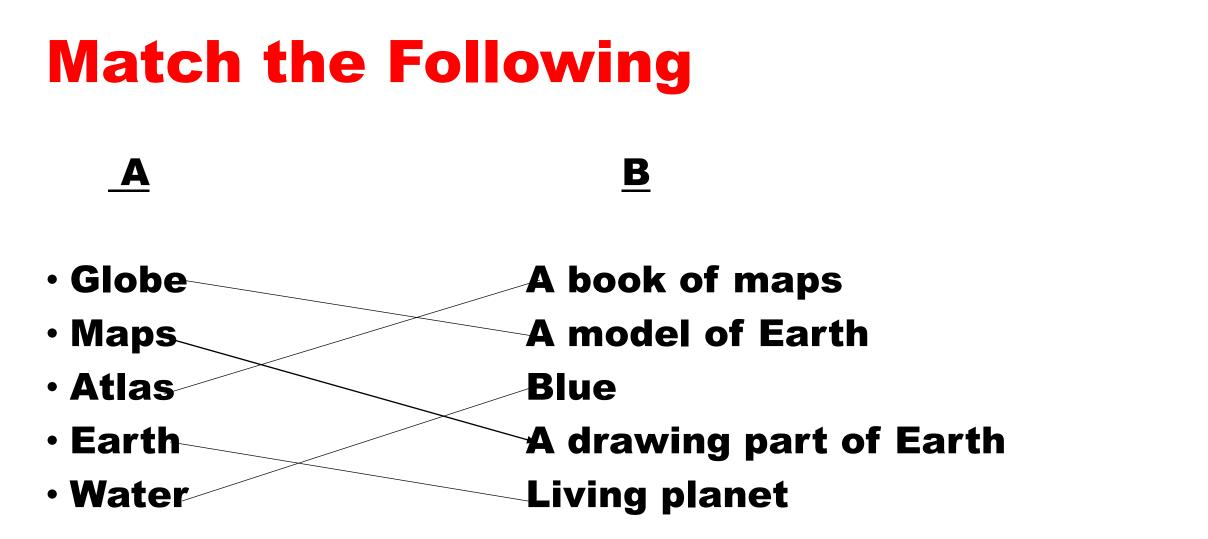
ATLAS



- An atlas is a book of maps.
- An atlas has a table of contents, an index, and a map key, which help you find information in an atlas.
- Atlases are also available in multimedia format.



0 CanStockPhoto.com - csp2040842





LEARNING OUTCOME :

CHILDREN GAIN BRIEF KNOWLEDGE ABOUT the MAPS AND GLOBES.



THANKING YOU ODM EDUCATIONAL GROUP

