

WELCOME TO ONLINE CLASS

SESSION: 5


CLASS: III

SUBJECT- SOCIAL SCIENCE

CHAPTER NUMBER: 04

CHAPTER NAME : OUR COUNTRY INDIA

SUBTOPIC: The Ghats, the Island



CHANGING YOUR TOMORROW

Website: www.odmegroup.org

Email: info@odmps.org

Toll Free: **1800 120 2316**

Sishu Vihar, Infocity Road, Patia, Bhubaneswar-751024

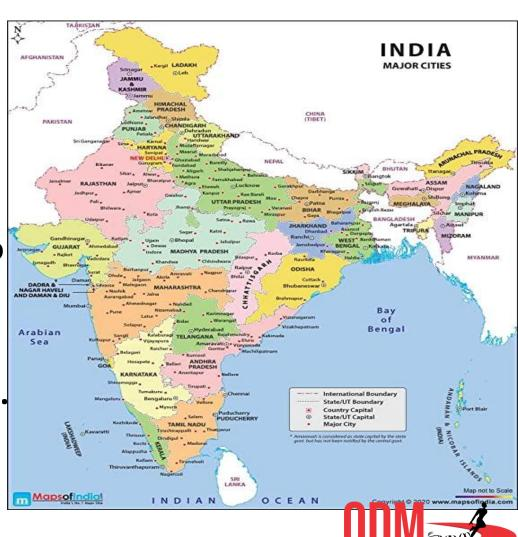
LEARNING OBJECTIVE:

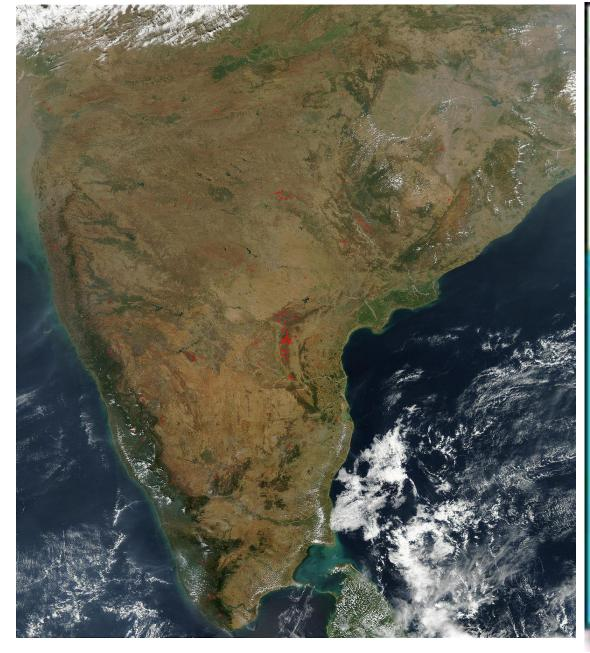
TO ENABLE THE CHILDREN TO KNOW ABOUT ISLAND OF INDIA



The Deccan Plateau and the Ghats:

- The southern part of India is a peninsula.
- A peninsula is a piece of land jutting into the sea and surrounded by large water bodies on its three sides.
- The Indian peninsula has the Bay of Bengal to its east, the Arabian sea to its west and Indian ocean to is south.
- This part of India is called the Deccan Plateau.
- A plateau is a flat-topped region that is raised above the surrounding land.





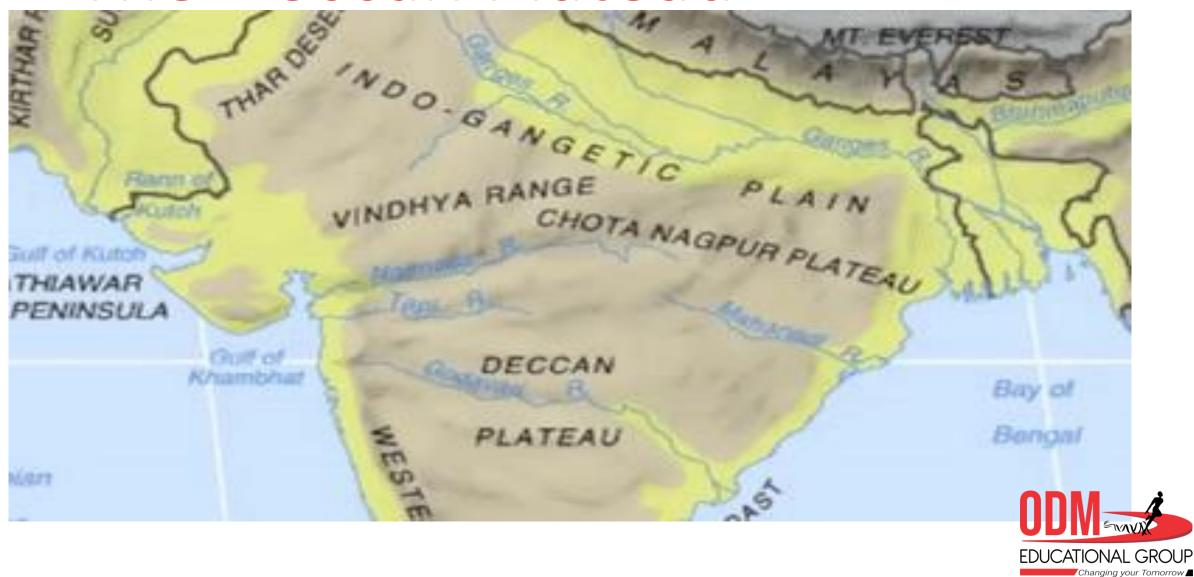


Plateau is a flat-topped landform that rises sharply from the surrounding area.





The Deccan Plateau



- The Deccan Plateau region has many rivers like the Krishna, Kaveri, Godavari and Mahanadi. These rivers are rain-fed.
- They often become dry during the summer, unlike the snow-fed rivers of the north.
- This region is very rich in minerals.
 Some parts of the plateau are covered with thick forests.
- This region has a moderate climate that is neither too hot nor too cold.

Southern Plateaus



The Southern plateaus are located to south of Northern plains.

It is triangular in shape.






SNOW FED RIVER



RAIN FED RIVER



EDUCATIONAL GROUP


Changing your Tomorrow

GHATS

- To the west of Decan
 Plateau mountains called
 Western Ghats.
- To the east of the Decan Plateau are mountains called Eastern Ghats.
- These mountains are not high as those in the Himalaya Range.



There are narrow stripes of plain land along the east and west coast called coastal areas





ISLAND



An island is a piece of land surrounded by water.



Islands of India

- In the Bay of Bengal there is a group of island called Andaman and Nicobar Island.
- In Arabian sea there is another group of island called the Lakshaweep Island.





Circle the odd one

- 1. Ganga, Mahanadi, Yamuna
- 2. Andaman Nicobar, Thar, Lakshadweep
- 3. Mountain, plain, sky
- 4. Krishna, Kaveri, Yamuna
- 5. Western ghats, Eastern ghats, Bay of Bengal
- 6. Arabian sea, Bay of Bengal, Indian Ocean



LEARNING OUTCOME:

Students will be know about the island of India



THANKING YOU ODM EDUCATIONAL GROUP

