

DATE: 16.04.21

SESSION: 4

CLASS: IV

SUBJECT: (SOCIAL SCIENCE)

CHAPTER NUMBER: 1

CHAPTER NAME: LANDFORMS OF THE WORLD

SUBTOPIC: COAST, PENINSULA, BAYS, ISLANDS

CHANGING YOUR TOMORROW

Website: www.odmegroup.org

Email: info@odmps.org

Toll Free: **1800 120 2316**

Sishu Vihar, Infocity Road, Patia, Bhubaneswar- 751024

Recapitulation:-

1. Identify the Landforms.













Deserts:-

Deserts are large extremely dry areas of land.

There is very little rainfall and few plants grow in deserts.

Desert soil having very extreme temperature.

In summer the days are very hot and nights are cool in winter days are cool and nights are very very cold.





Plateaus:

Area of land that is higher than the surrounding and more or less flat at the top is called plateau. Examples:

- The Deccan Plateau in the South India covers the Indian peninsula.
- The Tibetan plateau the Himalaya is the highest plateau in the world.
 It is also known as the roof of the world.
- The Columbia and Colorado plateaus are in the USA.





Remember and Share:-

- 1. Have you ever been to beach?
- 2. What you have observed?

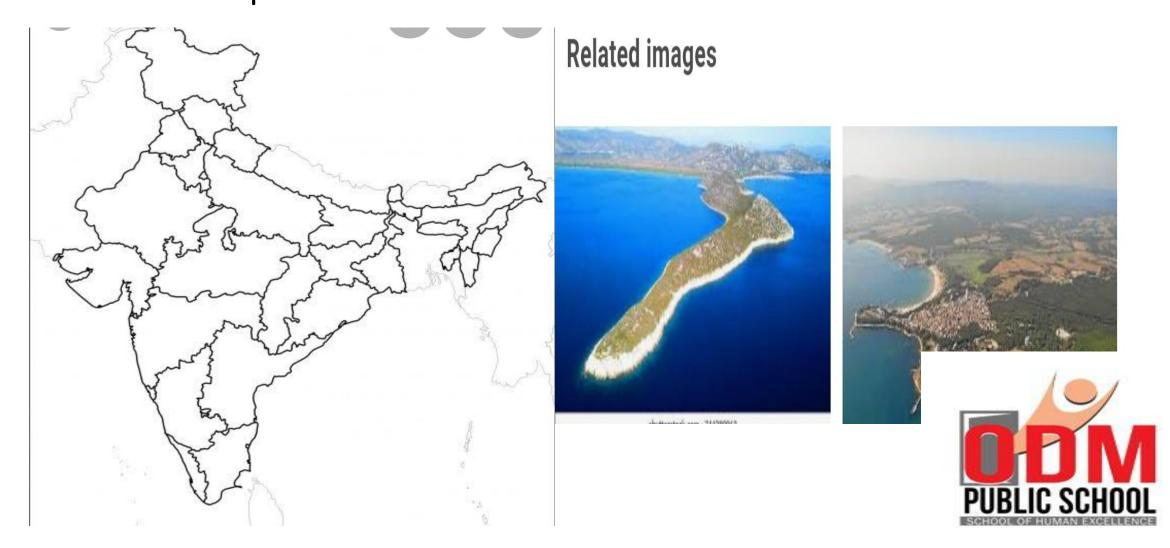


A landmass which projects into the sea and is surrounded by water on three sides is called Peninsula.

The tip of the peninsula is called <u>Cape</u>.



Example:- The Southern part of India is Peninsula.and the Southern tip of Indian Peninsula is called Cape Comorin.

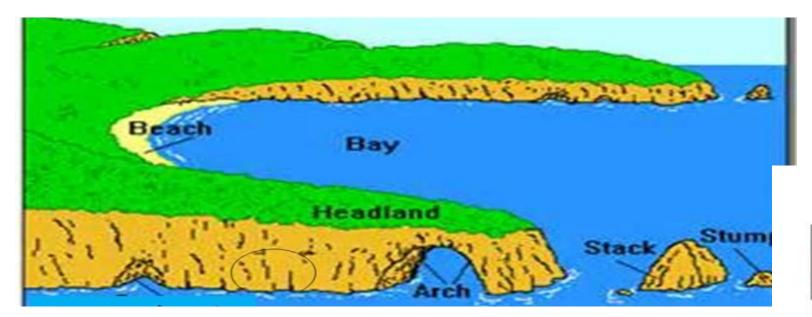


The Arabian Peninsula is the largest peninsula in the world.



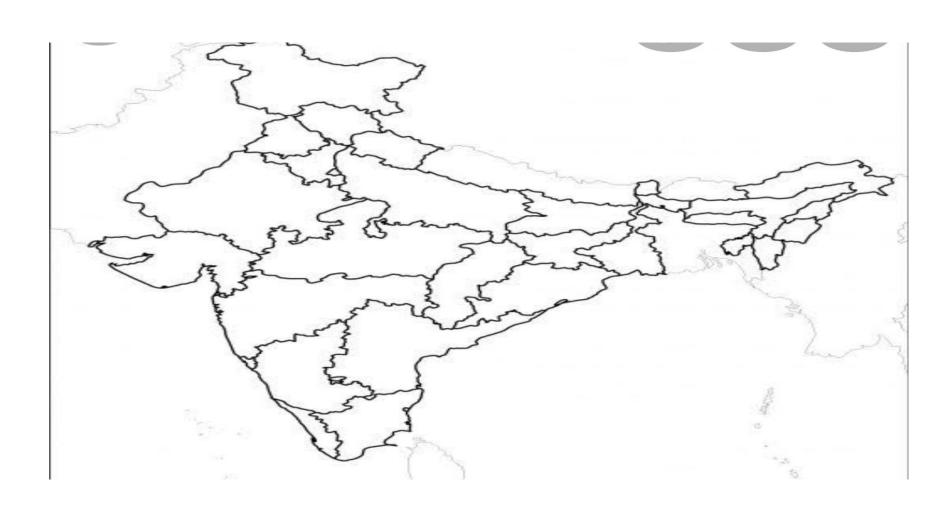


A bay is a water body running into land and surrounded on three sides by land.





Ex- The Bay of Bengal along with the Eastern Coast of India.





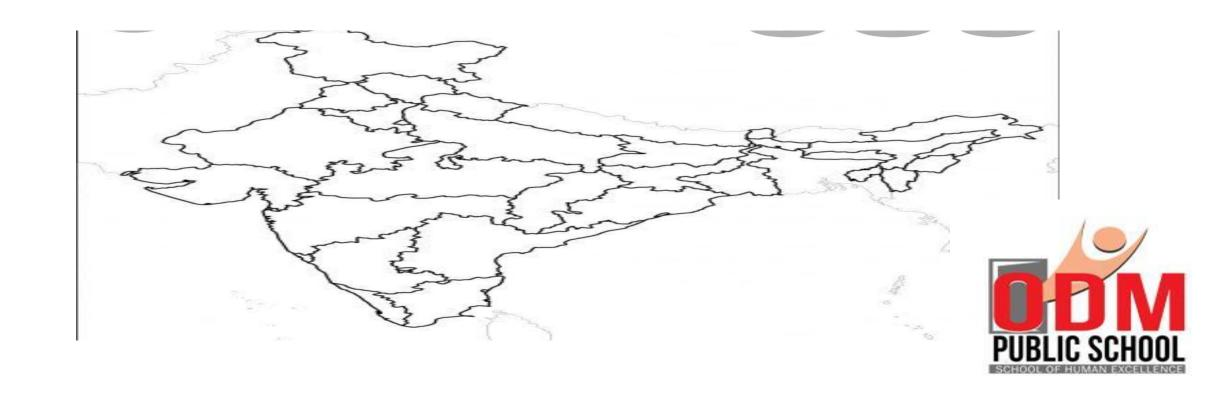
An Island is a land mass surrounded on by all sides water.



Example-Srilanka is an Island.

Andaman and Nicobar Islands in the Bay of Bengal are the group of Islands.

Australia is the largest Island in the world.



Answer the following questions:-

Q2. What are fold Mountains? Give an example.

Ans. Some Mountains are formed when two large landmasses push each other. They are called fold Mountains.

Example:- The Himalayas, Rockies in North America and the Alps in Europe are fold Mountains.



Homework:-

Make a collage of Landforms of the Earth In project record.



THANKING YOU ODM EDUCATIONAL GROUP

